

Mexico 2006 4th World Water Forum



Public Participation and Solidarity in Basin Management: Local Innovations and Lessons Learned



The experience of Procuenca San Juan in Public participation

Juan José Romero M., National Coordinator, MARENA, Nicaragua



Mexico City March 18, 2006







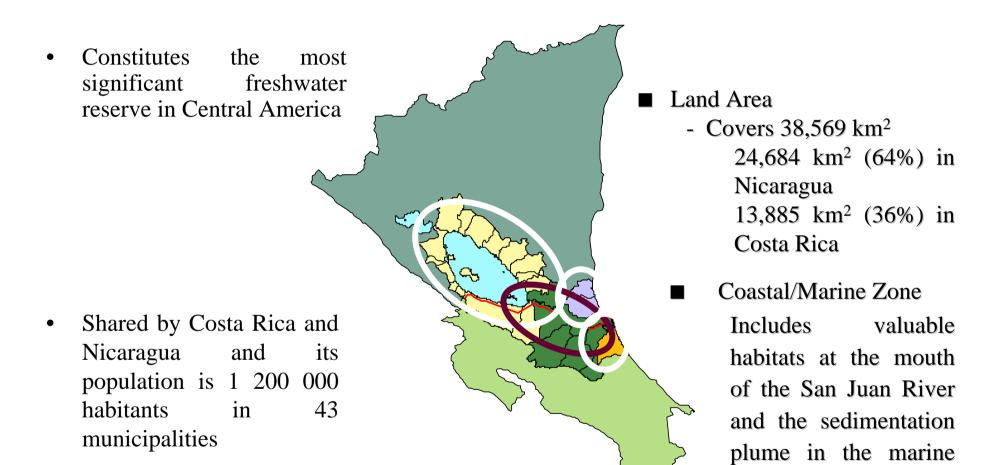








PROCUENCA SAN JUAN AREA



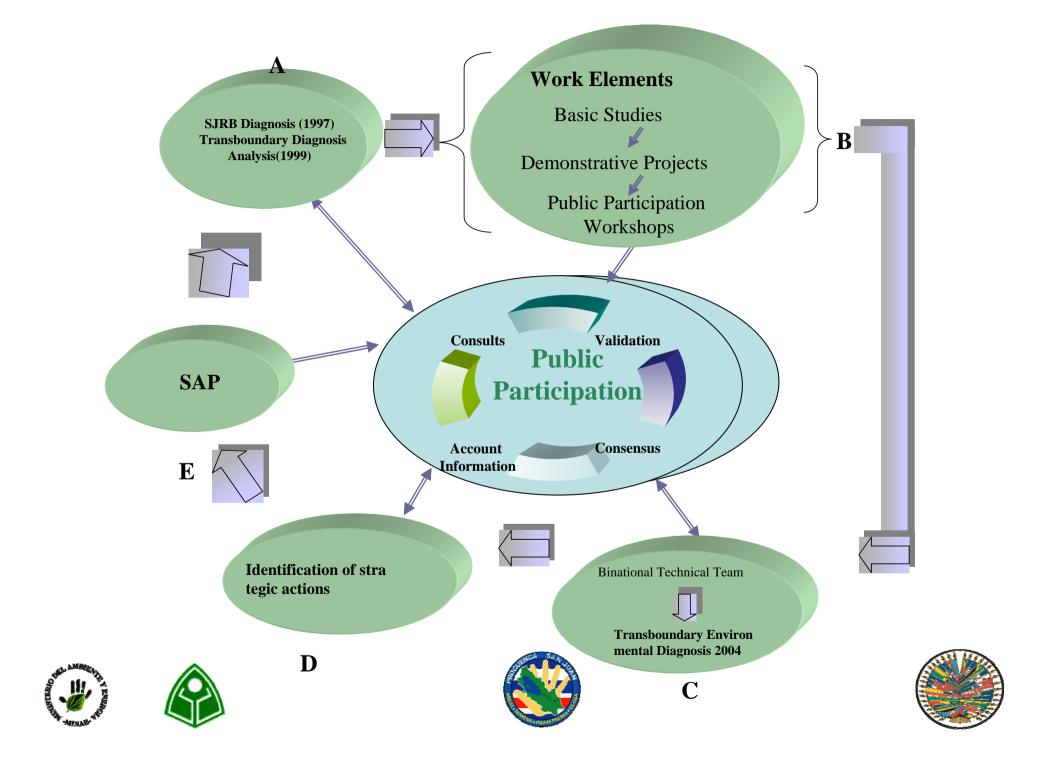








zone




DEVELOPMENT OF PROJECTS FOR ADEQUATE LAND USE





WORKING WITH THE STAKEHOLDERS



TRAINING AND STRENGHT FOR THE PROJECTS IMPLEMENTATION



LEARNING AND SHARING LOCAL EXPERIENCIES



THE OWNERSHIP AND LOCAL STAKEHOLDER PARTICIPATION



VALIDATION WORKSHOPS



PROCUENCA-SAN JUAN INSTITUTIONAL MAPING:

An information and communication tool for taking decisions in the San Juan River Basin and its coastal zone.

Establishing strategic and building the institutionalism with the stakeholders in the national territories and through the borders.

Local government organizations for management of ecosystems and transboundary hydrological resources.

Collaboration agreements for research and studies about quantity and water quality, aquatic critical habitats and sedimentation.

Transboundary cooperation for the integrated management of coastal and marine zone.

THE MUNICIPALITIES IN THE FORMULATION AND IMPLEMENTATION OF SAP

- ASSOCIATION OF MUNICIPALITIES AS MEMBER IN THE STEERING COMMITET OF PROCUENCA SAN JUAN
- **✓** AS DIRECT EXECUTIONERS
- INTEGRATED IN BASIN COMMITTEES
- PARTICIPATING IN VALIDATION
 WORKSHOPS OF THE PROJECTS AND MAIN DOCUMENTS OF PROCUENCA SAN JUAN











Actions for the formulation and implementation of SAP

- □Building the IDENTITY of Procuenca San Juan
- □Promoting the comprehensive and opened public participation empowering to the stakeholders through the their ownership
- □Doing institutional arrangements
- □Following and monitoring the real Public participation



