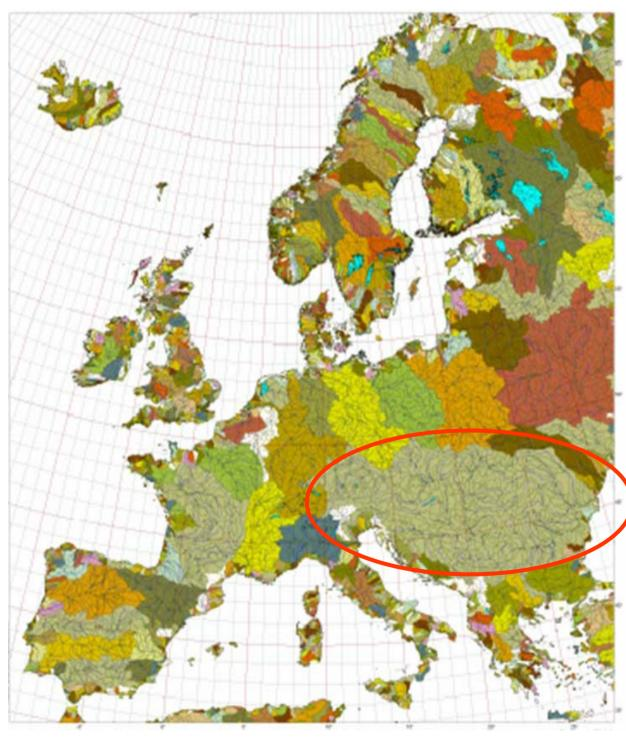


## **Content Presentation**

- Danube River Basin
- Transboundary Water Management
  - Joint Action Program
  - WFD Implementation
  - Flood Action Program
- Transboundary Cooperation within Danube Basin- examples



## The Danube River Basin

- 800.000 km<sup>2</sup>
- 81 million people
- 13 countries (+5)

#### **About Romania**

- 97.8 % of the RO surface is included in the DRB
- 30 % of the DRB surface is in Romania
- 27 % of the DRB population is leaving in Romania

# Transboundary Danube Water Management Constraints



- **→** Regional social and economic disparities
- → The particular situation of transition countries and the requirements for EU accession
- → Major tributaries are transboundary rivers

## Countries in the Danube River Basin

**Germany** 

**A**ustria

**Czech Republic** 

Slovak Republic

Hungary

**Slovenia** 

Croatia

Serbia & Muntenegro

**B**ulgaria

Romania

Moldova

Ukraine

Bosnia-Herzegovina

**European Commission** 

**ICPDR** 

#### **Small territories**

**Switzerland** 

**Italy** 

**Poland** 

**Albania** 

Macedonia

#### MAIN WATER MANAGEMENT GOAL

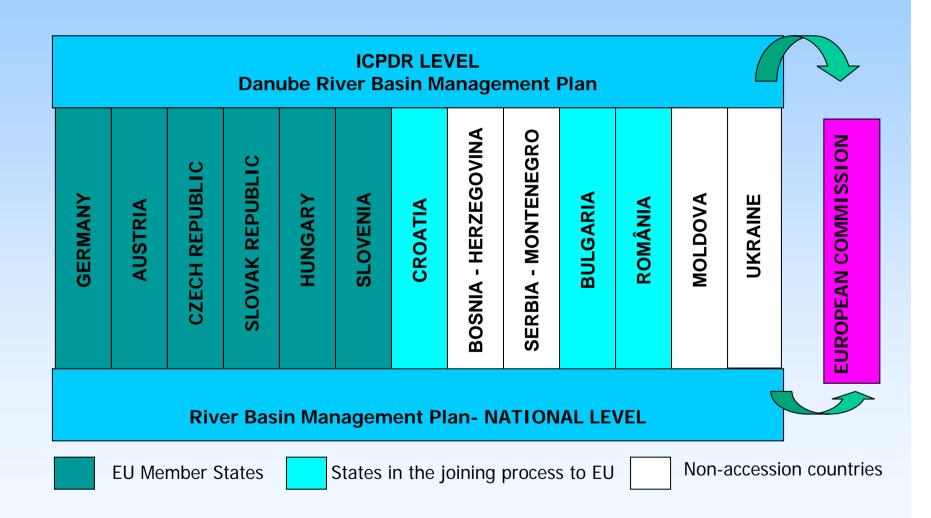
# ASSURE THE PROTECTION OF WATER AND ECOLOGICAL RESOURCES FOR SUSTAINABLE DEVELOPMENT IN DANUBE RIVER BASIN



# **JAP Policies and Strategies**

- → River Basin Management and implementation of the EU Water Framework Directive;
- **→** Emission inventory and pollution reduction;
- **→** Restoration of wetlands and flood plains;
- → Transnational Monitoring Network (TNMN)
- → Priority substances / recommendations on BAT & BEP;
- → Accident warning system (AEWS) and prevention;
- **→** Domestic and basin wide water balance.

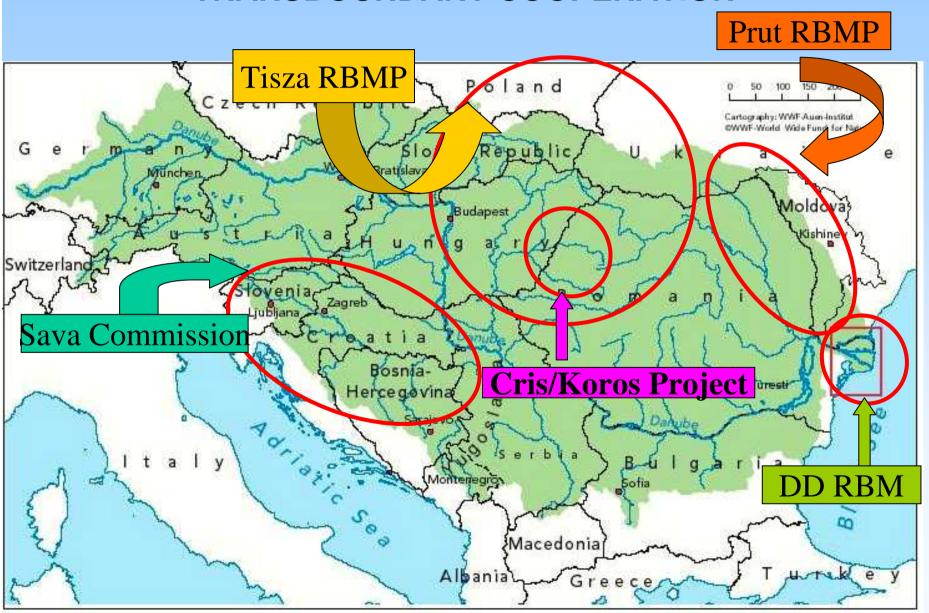
# IMPLEMENTATION OF THE WFD IN THE DANUBE RIVER




### FLOOD ACTION PROGRAM

- **✓ INCREASE REACTION CAPACITY**
- ✓ MITIGATION OF FLOODS EFFECTS AND DAMAGES
- ✓ COMMON PROCEDURE TO ELABORATE FLOOD RISK MAP
- **✓ HARMONITION OF FORECAST SYSTEM**
- ✓ MODERN JOINT PROCEDURES FOR WARNING SYSTEM
- ✓ ESTABLISHING FLOODING TRANSBOUNDARY AREAS WITH MAJOR RISK
- ✓ ELABORATION OF JOINT FLOOD INTERVENTION PLAN

# DANUBE RIVER BASIN TRANSBOUNDARY COOPERATION





Thank you for your attention!